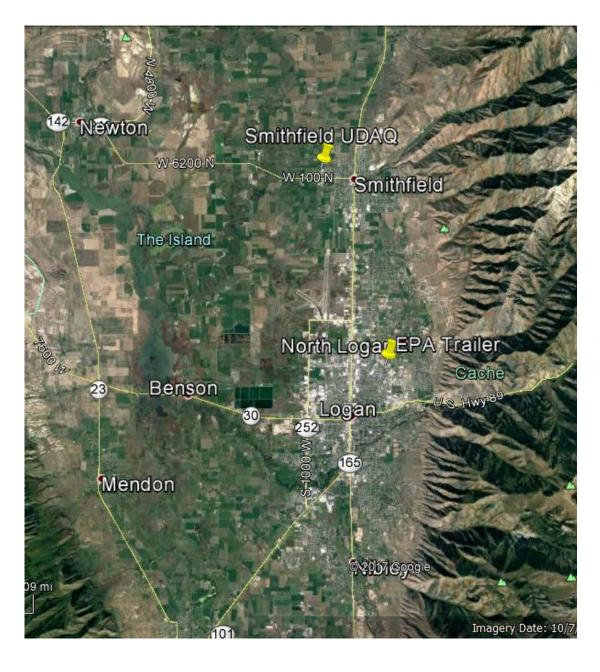
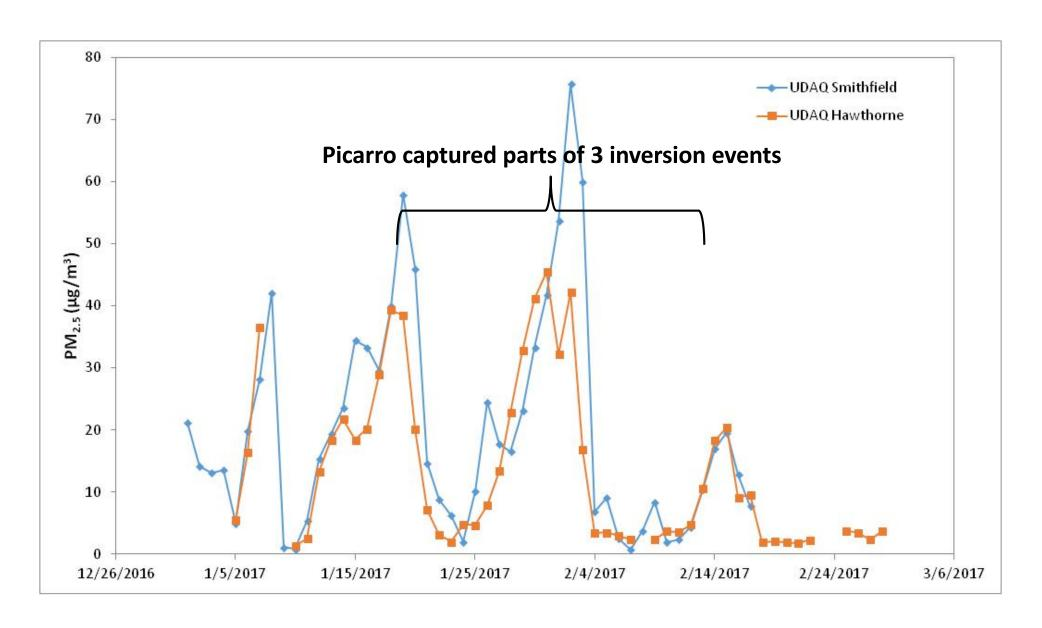
Cache Valley Sample Locations

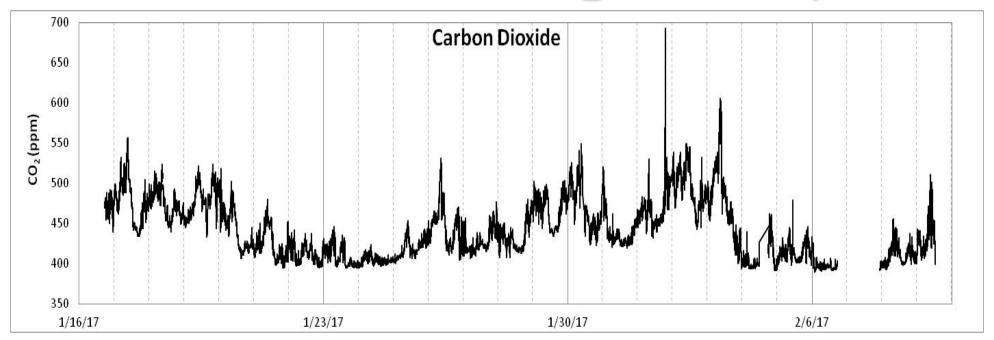


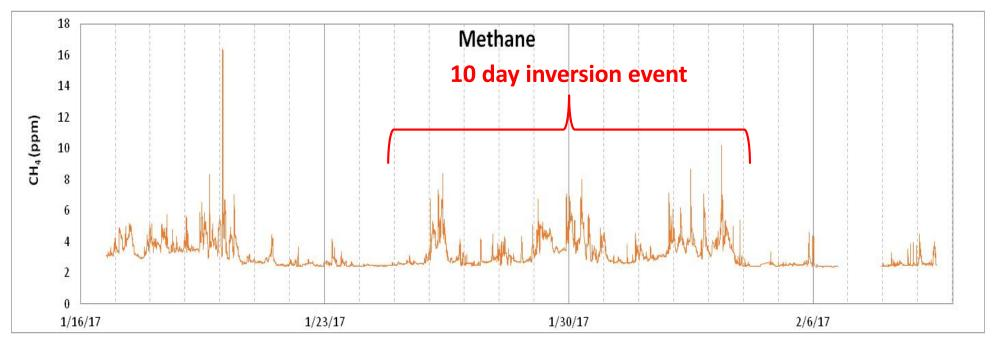
- EPA trailer located near USU campus in Logan, UT
 - Picarro @ EPA trailer
 - NH₃, CO₂, CH₄
 - ≈5 sec data
 - Sampled 1-16-17 to 2-14-17
- UDAQ CV monitoring site located in Smithfield
 - approx. 9.8 km from EPA trailer
 - approx. 28 m elevation difference (SM lower)

UDAQ 24-hr PM_{2.5}

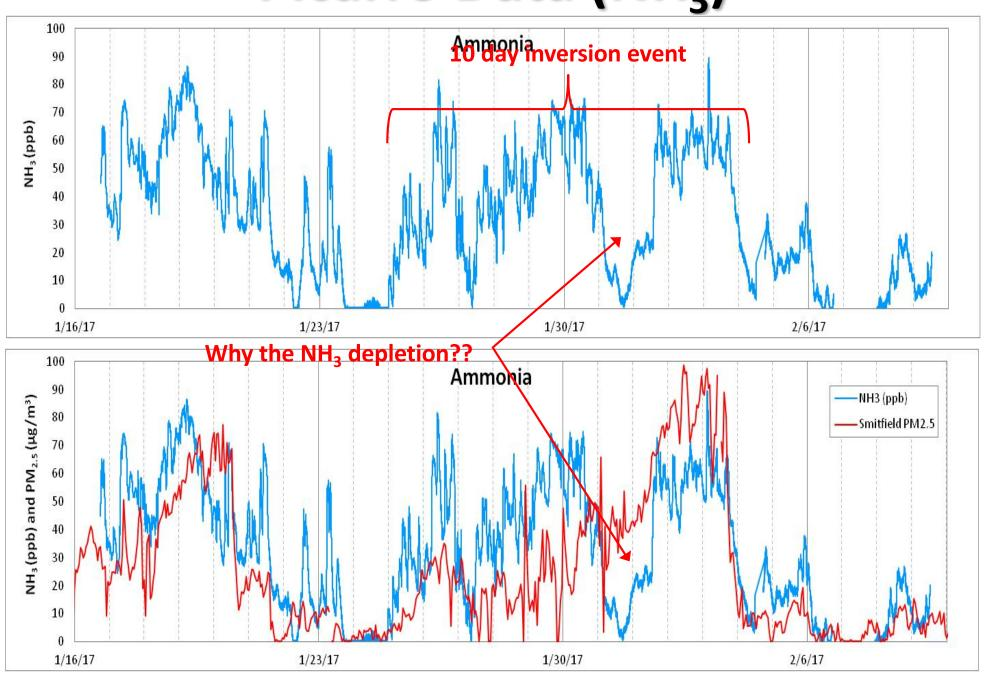


Picarro Data (CO₂ and CH₄)

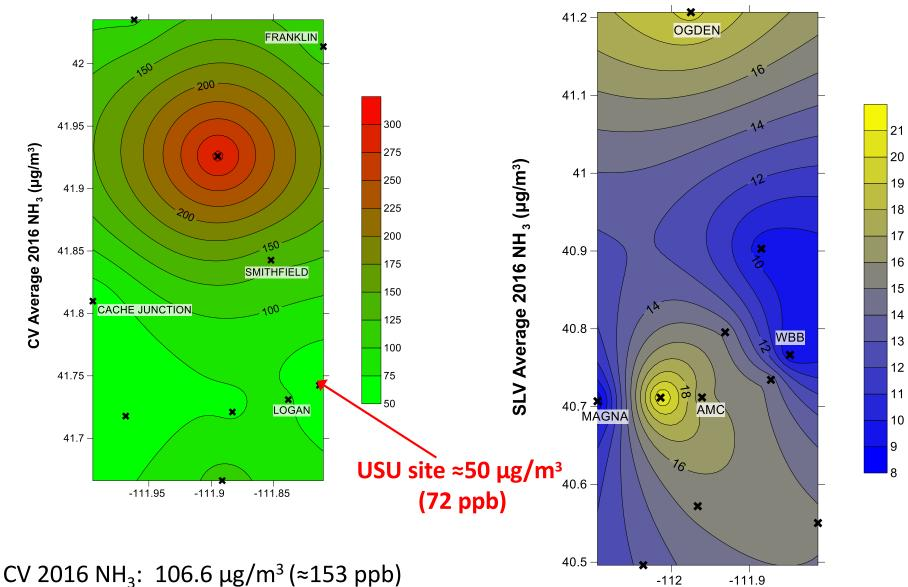




Picarro Data (NH₃)



Jan/Feb 2016 Passive NH₃ (NADP talk)

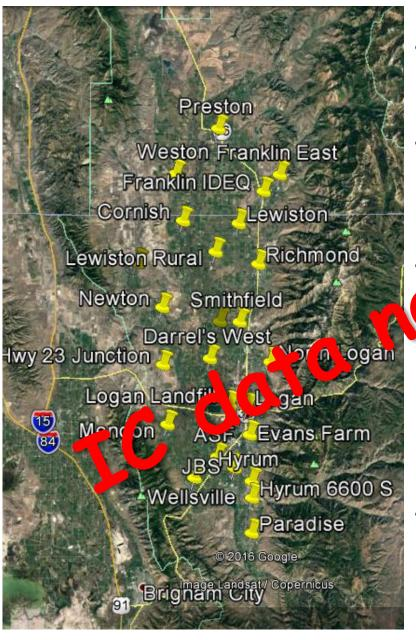


- five 7-day sample periods in 2016

-2006 winter NH₃: 29.1 μg/m³ (≈42 ppb)

Wasatch Front 2016 NH₃: $14.2 \mu g/m^3 (\approx 20 ppb)$

2107 Passive NH₃ Sampling Networks



- Ogawa passive NH₃ samplers
- IC analysis (USDA, Dr. Phil Silva)
- 25 site in Cache Valley
 - Some sites intentional located near probable high emission areas
 - 11 sites located along the Wasatch Front

